## AGENDA REGULAR DRAINAGE MEETING OCTOBER 31, 2018 1:00 P.M.

- 1. Open Meeting
- 2. Approve Agenda
- Approve Minutes
   Wednesday, October 24, 2018 Regular Drainage Meeting

Documents:

10\_24\_2018 - DRAINAGE MINUTES.PDF

4. DD 148 - Approve Work Order Request #227

Documents:

DD 148 WO 227 REQUEST.PDF DD 148 WO 227 MAP.PDF

5. DD 146 - Approve Work Order Request #228

Documents:

DD 146 WO 228 MAP.PDF DD 146 WO 228 REQUEST.PDF

6. DD 9 - Approve Work Order Request #229

Documents:

DD 9 WO 229 MAP.PDF DD 9 WO 229 REQUEST.PDF

7. DD 62 - Approve Work Order Request #230

Documents:

DD 62 WO 230 REQUEST.PDF DD 62 WO 230 MAP.PDF DD 62 WO 230 NEW MAP.PDF DD 62 REPAIR SUMMARY OWASA FINISHER 2017.PDF

8. DD 38 - Approve Work Order Request #231

Documents:

DD 38 WO 231 REQUEST.PDF DD 38 WO 231 MAP.PDF 9. DD 165 - Approve Work Order Request #232

Documents:

DD 165 WO 232 REQUEST.PDF DD 165 WO 232 MAP.PDF

10. DD 167 - Discuss, With Possible Action, Landowner Concerns

Documents:

DD 167 WO 208 DETAIL SUMMARY.PDF

11. DD 55-3 Lat 9 - Discuss, With Possible Action, Repair Summary For Work Order #224

Documents:

DD55-3\_LAT9\_WO224.PDF

12. DD H-F 1 - Discuss, With Possible Action, Updates To Work Order #140 Project
Tenant was to remove/kill willow trees but they are still standing. Engineer recommends
removal/treatment this fall or next spring to prevent root growth and obstruction of tile.

Documents:

DD H-F 1 OUTLET.PDF

13. DD 1 - Discuss, With Possible Action, Spot Repairs Needed

Documents:

\_10182017-1095.PDF

14. Approve Utility Permit Application #2018-14 With Heart Of Iowa

Documents:

2018-14 UTILITY PERMIT HEART OF IOWA.PDF

15. DD 55-3 Lat 9 - Discuss, With Possible Action, Updates To Work Order #134

Documents:

DD 55-3 LAT 9 WO 134 UPDATE.PDF

- 16. Other Business
- 17. Adjourn Meeting

#### REGULAR DRAINAGE MEETING

10/24/2018 - Minutes

### 1. Open Meeting

Hardin County Board of Supervisors Co-Chairperson, Renee McClellan, opened the meeting via teleconference. Also present was Supervisor, Lance Granzow; Drainage Clerk, Tina Schlemme. Absent: BJ Hoffman.

#### 2. Approve Agenda

Granzow moved, McClellan seconded to approve the agenda as presented with the addition of 'Approve Utility Permit #2018-13 With Radcliffe Telephone Company' per continuation of last week's discussion. All ayes. Motion carried.

### 3. Approve Minutes

Granzow moved, McClellan seconded to approve the minutes of the October 17, 2018 regular drainage meeting. All ayes. Motion carried.

#### 4. Approve Claims For Payment

Granzow moved, McClellan seconded to approve the claims for payment with pay date of Friday, October 26, 2018. All ayes. Motion carried.

DD 167 ENG SVCS 9/14-10/12	Clapsaddle-Garber Assoc	\$	964.00
DD 124 ENG SVCS 8/27-9/20	Clapsaddle-Garber Assoc	\$	721.35
DD 55-3 LAT 9C PAY ESTIMATE 5	Hands On Excavating LLC.	\$	399.28
DD 25 LEGAL SERVICES	The Davis Brown Law Firm	\$	560.00
DD 25 ENG SVCS 9/14-10/12	Clapsaddle-Garber Assoc	\$ 2	2,284.70
DD 55-3 LAT 12 LEGAL	The Davis Brown Law Firm	\$	752.50
DD 95 WO 162 CLAIM FOR DMGS 2018 SOYBEANS	Cleveland, James O	\$ 1	,304.04
DD 55-3 LAT 9 PAY EST 5	Hands On Excavating LLC.	\$	538.60

### 5. Discuss, With Possible Action, Repair Summary For Utility Permit #2018-4

Granzow moved, McClellan seconded to waive the signage requirement for Utility Permit #2018-4 with Heart of lowa due to the utility being installed under the road surface and the drainage facility being an open ditch. All ayes. Motion carried.

#### 6. Approve Utility Permit #2018-11 With Century Link

Granzow moved, McClellan seconded to approve Utility Permit #2018-11 with Century Link for placing fiber optic cable in the north ROW of 170th Street from O Avenue to N Avenue. All ayes. Motion carried.

### 7. Approve Utility Permit #2018-12 With South Front Networks

Granzow moved, McClellan seconded to approve Utility Permit #2018-12 with South Front Networks for boring fiber optic cable in the south ROW of US Hwy 65, contingent on South Front submitting the full set of plans as requested. All ayes. Motion carried.

### 8. Other Business

Granzow moved, McClellan seconded to approve Utility Permit #2018-13 with Radcliffe Telephone Company to install fiber optic cable to new residence near the intersection of Co Hwy S21 and Co Hwy D41. All ayes. Motion carried.

#### 9. Adjourn Meeting

Granzow moved, McClellan seconded to adjourn the meeting. All ayes. Motion carried.




Date:	10/25/2018	
Work Order #:	WO00000227	
Drainage District:	Drainage Districts \DD 148 (51160)	
Sec-Twp-Rge:	<u>07-89-19</u> <b>Qtr Sec:</b> <u>NE SE</u>	
Location/GIS:	89-19-07-400-002	
Requested By:	Ross Enslin	
Contact Phone:	(641) 425-6307	
Contact Email:	ross.enslin@gmail.com	
Landowner (if different):	Rameyer Trust & Pat Knipfel	
Description: Repair labor, materia	DD 148 Main - Blowout in NE SE halfway between white flags. Crops are out.	en road and property line. Marked with
Repaired By:		Date:
Please reference worl	k order # and send statement for services to:	Hardin County Auditor's Office Attn: Drainage Clerk 1215 Edgington Ave, Suite 1 Eldora, IA 50627 Phone (641) 939-8111 Fax (641) 939-8245
For Office Use Only		
Approved:		Date:



 $W \longrightarrow E$ 

Date: 10/25/2018



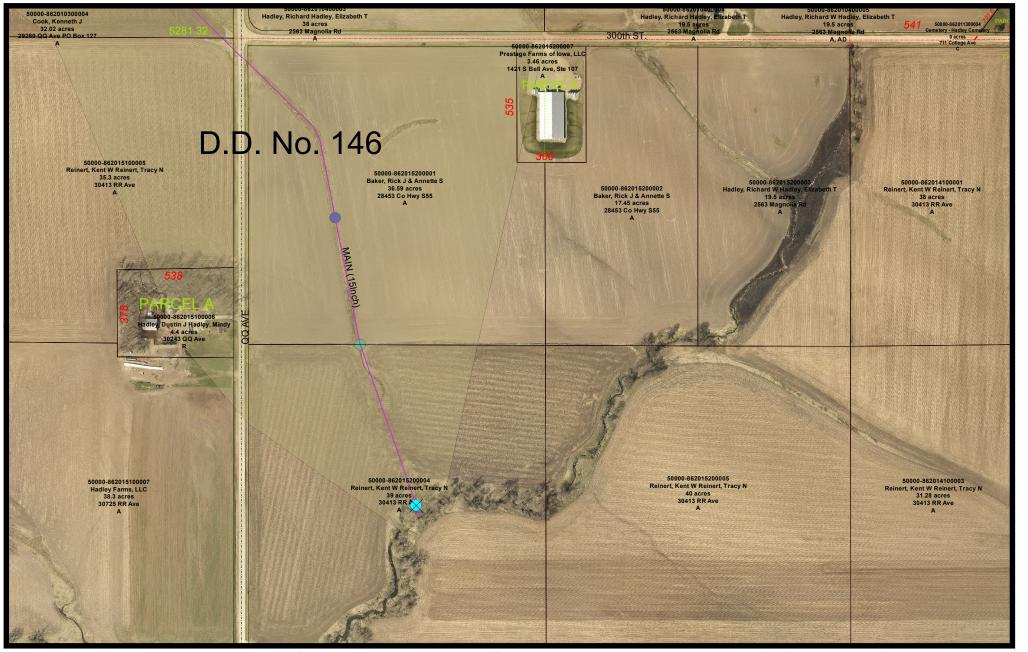






0 0.035 0.07 0.14 0.21 0.28 Miles

Date: 10/26/2018



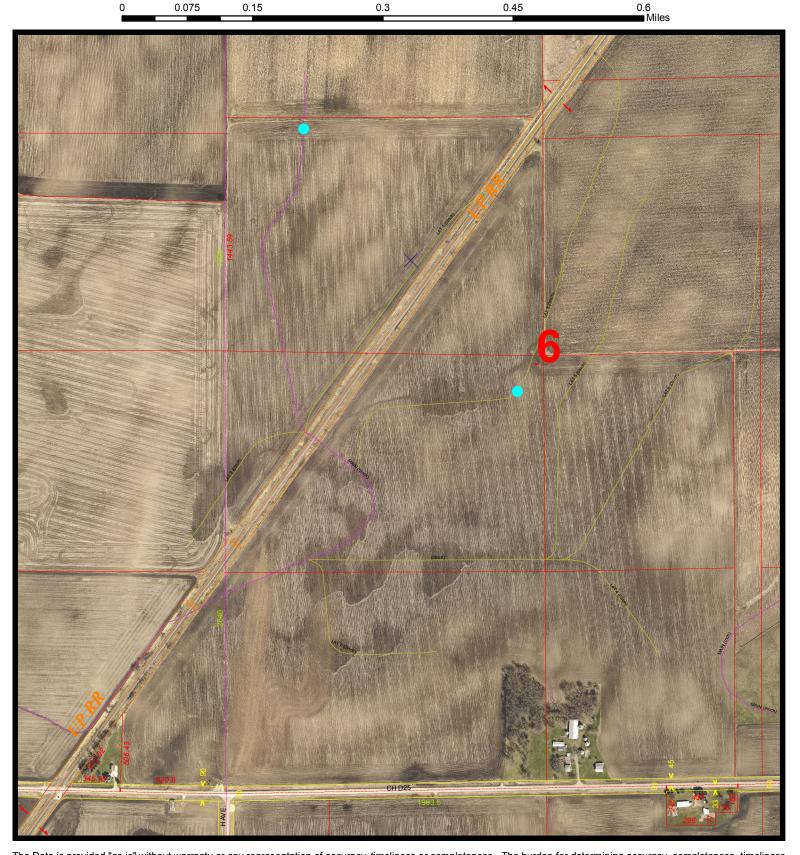


Date:	10/26/2018			
Work Order #:	W000000228			
Drainage District:	Drainage Districts \D	D 146 (5115	58)	
Sec-Twp-Rge:	15-86-20	_ Qtr Sec:	NE	
Location/GIS:	86-20-15-200-004			
Requested By:	Kent Reinert			
Contact Phone:	(641) 640-5431			
Contact Email:				
Landowner (if different):				
Repair labor, material	so not sure if caused of field.	damage. Er	nd rows are harve	into field. Had a beaver dam last year sted so have access from south edge
Repaired By:				Date:
Please reference work	k order # and send sta	itement for	services to:	Hardin County Auditor's Office Attn: Drainage Clerk 1215 Edgington Ave, Suite 1 Eldora, IA 50627 Phone (641) 939-8111 Fax (641) 939-8245
For Office Use Only				
Approved:				Date:





Date: 10/26/2018





Date:	10/26/2018			
Work Order #:	WO00000229			
Drainage District:	Drainage Districts \D	D 9 (51022)		
Sec-Twp-Rge:	06-88-21	_ Qtr Sec:	SW	
Location/GIS:	88-21-06-300-002			
Requested By:	Scott Renaud (Tenan	t)		
Contact Phone:	(641) 751-4734			
Contact Email:				
Landowner (if different):	Tom Roberts			
Repair labor, material	500 yards southeast except those around	of RR and ar		rater. Blowout approximately 300-RR along fenceline. All crops are out
Repaired By:				Date:
Please reference work	corder#and send sta	tement for	services to:	Hardin County Auditor's Office Attn: Drainage Clerk 1215 Edgington Ave, Suite 1 Eldora, IA 50627 Phone (641) 939-8111 Fax (641) 939-8245
For Office Use Only				
Approved:				Date:



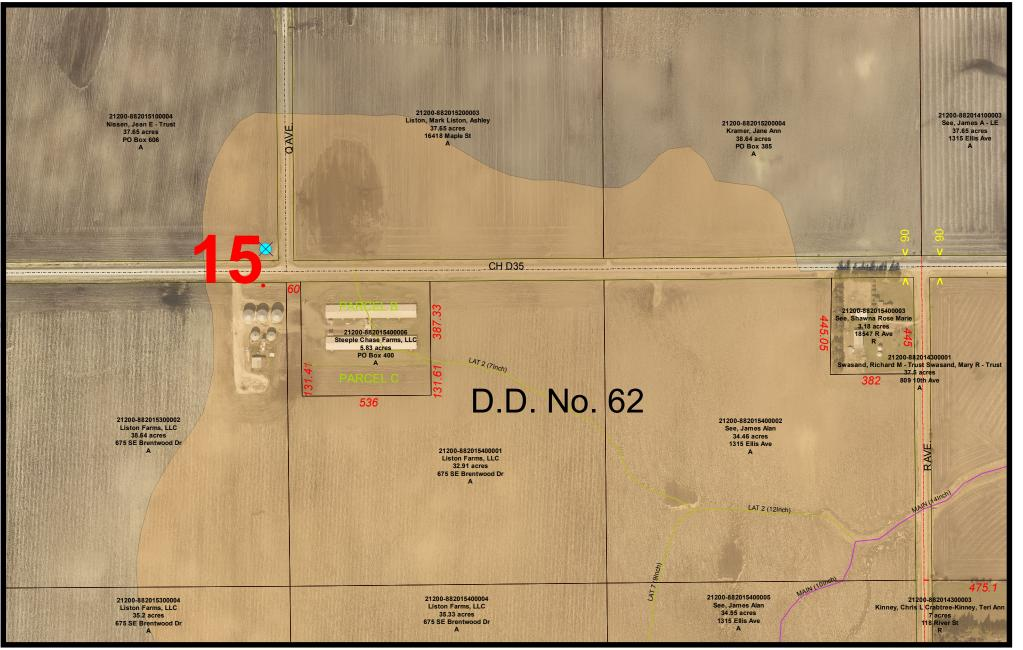
Date:	10/29/2018			
Work Order #:	W000000230			
Drainage District:	Drainage Districts \D	D 62 (51092	2)	
Sec-Twp-Rge:	15-88-20	_ Qtr Sec:	SE NW	
Location/GIS:	88-20-15-100-004			
Requested By:	Jack Nissly			
Contact Phone:	(641) 648-4285			
Contact Email:				
Landowner (if different):	Jean Nissen Trust			
Repair labor, material	water problem here where this land outle Jack when will be ou	and they wo	ould like to know w	IW 15-88-20. There has never been a where lateral 2 tile is exactly and ted with hog farm to SE. Please call
Repaired By:				Date:
Please reference work	k order # and send sta	tement for	services to:	Hardin County Auditor's Office Attn: Drainage Clerk 1215 Edgington Ave, Suite 1 Eldora, IA 50627 Phone (641) 939-8111 Fax (641) 939-8245
For Office Use Only				
Approved:				Date:



 $W \longrightarrow E$ 

0 0.0325 0.065 0.13 0.195 0.26

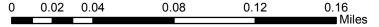
Date: 10/29/2018

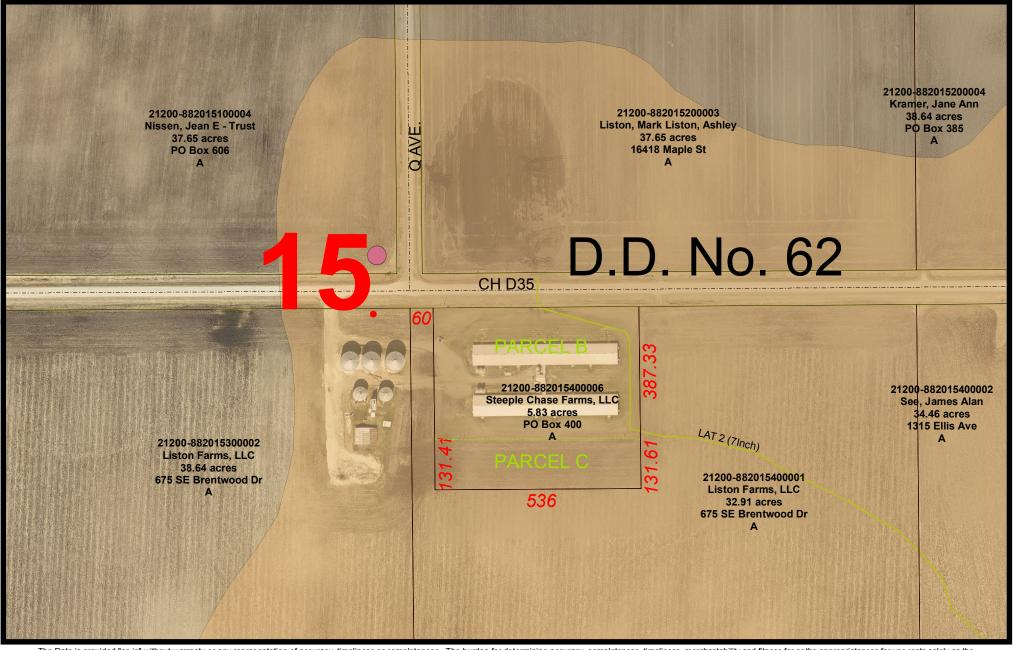






Date: 10/29/2018





## **Drainage District:**

62 Lateral 2

## Repair Summary:

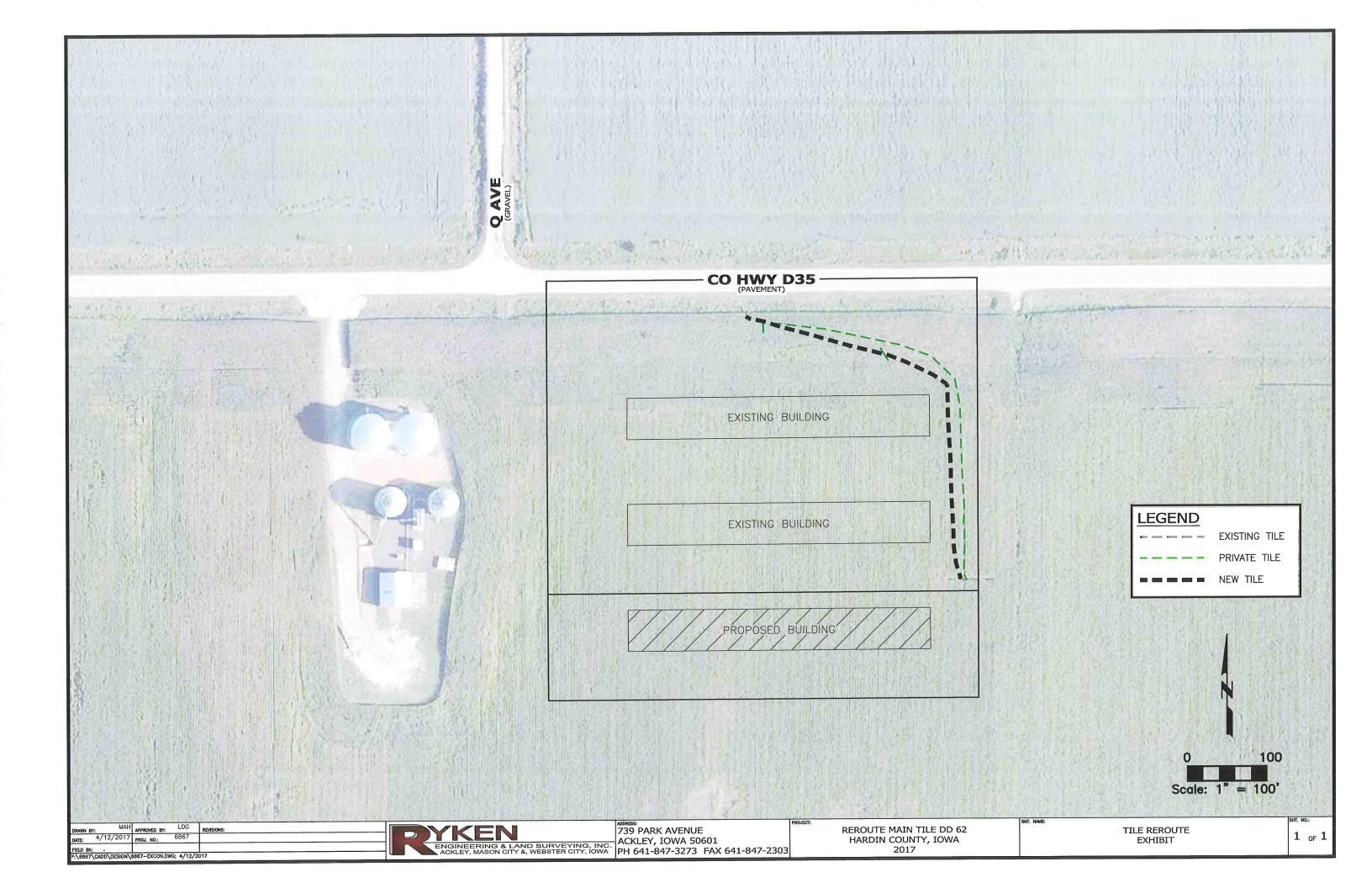
Landowner located in the NW¼ SE¼ of Section 15, Township 88 North, Range 20 West rerouted the existing Lateral 2 tile per District Trustees request with 8" diameter dual wall HDPE and rock bedding over top of pipe. Remaining 8" diameter single wall HDPE (previous rerouted tile) was left in place to be used a private tile only. All connections were performed with either factory couplings or concrete collars. Active private tile that were crossed during installation were either reconnected to themselves or connected to the rerouted Lateral 2 tile (i.e. dual wall HDPE). Trench was backfilled and soil was mounded to allow for settling. Landowner indicated that they would take care of leveling and seeding after settling has occurred.

## Contractor Time and Materials (spent while Ryken was on-site):

Did not track as all work was at landowner's expense.

## **Additional Actions Recommended:**

None.



CONSTRUCTION ENGINEERING	]
OBSERVATION REPORT	

CONSTRUCTION ENGINEERING		DATE:	03/31/2017		
OBSERVATIO	ON REPORT				
PROJECT NUMBER:	6867/DD#62	DAYS OF WEEK:	S M	TWI	FS
COUNTY, ROUTE, ROAD:	S. of HWY D35	— SHEET NO.	1	OF	1
LOCATION: NW1/4 SE1/4 Se	ect. 15/Twp. 88/Rge. 20	ndrawnia .			

DESCRIPTION OF WORK AND MATERIAL USED FOR EACH OPERATION, INCLUDING NAME, ITEM NO. AND LOCATION

- 8:00 A.M. CONSTRUCTION OBSERVER ON-SITE WITH BACKHOE & 2 MAN CREW ON SITE SET UP GPS BASE ON HARDIN COUNTY GPS MONUMENT 8054
- 8:30 A.M. GPS BASE SET UP
- 8:35 A.M. 2ND CREW (2 MEN AND CAT TRACK SKIDLOADER) WITH SHOWED UP WITH 8" HDPE TILE (MEASURES 0.73' FROM TOP OUTSIDE OF DUAL WALL TO FLOWLIN
- 8:40 A.M. SOUTHEAST END OF EXISTING MAIN TILE EXPOSED

DOWNSTREAM ELEVATION = 1110.01 = (1109.95+1110.06) / 2

UPSTREAM ELEVATION = 1111.84

**DISTANCE** = 526.5'

CALCULATED GRADE TO BE 0.34%.

- 8:55 A.M. PICT 4845 = LOOKING SOUTH AT TEE REMOVED
- 9:02 A.M. PICT 4846 = LOOKING WEST IN 7" VCP TILE. TILE IS CLEAN WITH 2-1/2" ± FLOW
- 9:03 A.M. PICT 4847 = LOOKING EAST IN 7" VCP TILE WITH 3-1/2"± FLOW
- **9:26 A.M.** PICT 4848 = LOOKING IN 6" VCP TILE
- 9:40 A.M. START GRADING TRENCH FOR TILE
- 10:45 A.M. CONTRACTOR (QUALITY DRAINAGE SOLUTIONS) QUITTING FOR DAY. THEY TOR DUE TO SUGAR SAND & BANK EXCAVATION CAVING IN (SEE PICT 4849 A) PATCHED TILE UNTIL TOMORROW (SEE PICT 4850)
- 11:00 A.M. CONTRACTOR LEFT SITE (SEE PICT 4852 AND 4854)

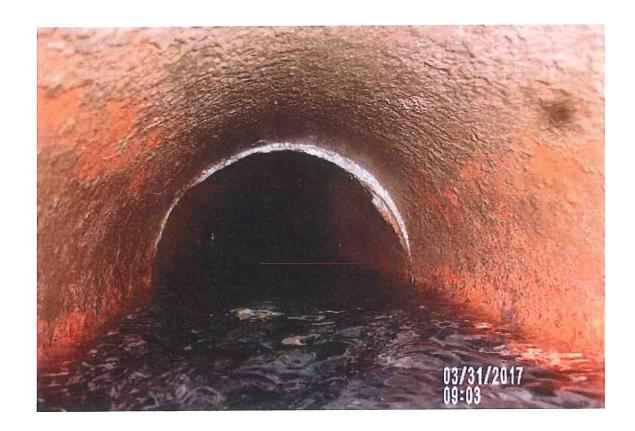
I Certify that the work described in this report was incorporated into this contract unless otherwise noted.						
Observer's Signature:	Dean Penning	Date Prepared:				
Reviewed by:		Engineer				
			Date Reviewed			

03/31/2017
MTWTFS
1 OF1
G CONTRACTOR/SUB
ALREADY WORKING.
DUAL WALL NON-PERF
NE OF DUAL WALL)
V
NEED BIGGER EXCAVA-
ND 4851). TEMPORARILY
110 1001). IDIM OIUMUDI
se noted.
Reviewed





PICT 4846





PICT#4848





PICT# 4850





PICT# 4852



CONSTRUCTION ENGINEERING	
OBSERVATION REPORT	

CONSTRUCTION ENGINEERING		DATE:	04/01/2017			
OBSERVATIO	ON REPORT					
PROJECT NUMBER:	6867/DD#62	DAYS OF WEEK:	S M	TWI	FS	
COUNTY, ROUTE, ROAD:	S. of HWY D35	SHEET NO.	1	OF	1	
LOCATION: NW1/4 SE1/4 Se	et 15/Twn 88/Rge 20					

DESCRIPTION OF WORK AND MATERIAL USED FOR EACH OPERATION, INCLUDING CONTRA NAME, ITEM NO. AND LOCATION

- 7:25 A.M. ARIVED ON-SITE AND SET UP GPS BASE ON PT #2. CONTRACTOR WAS ALREADY EXCAV VOLVO EXCAVATOR TO INSTALL 8" DUAL WALL HDPE TILE.
- 7:40 A.M. CHECKED GPS INTO SURVEY MARK AT PT #3 (HORIZ AND VERT CHECKS) CONTRACTOR INSTALL TILE WITH ROCK BEDDING PAST TOP OF PIPE.
- 8:00 A.M. 1ST PIPE IN. CHECKED ELEVATION AT END = PT #38. SOIL CONDITIONS ARE STILL SUGA 4855
- 8:47 A.M. 2ND PIPE IN. CHECKED ELEVATION AT END = PT #39. PICT 4856 AND 4857
- 9:11 A.M. 3RD PIPE IN. CHECKED ELEVATION AT MIDDLE = PT #40. SOIL CONDITIONS STARTING BY END OF 3RD PIPE
- 9:54 A.M. 4TH PIPE IN. CHECKED ELEVATION = PT #42
- 10:10 A.M. GRADING TRENCH BOTTOM FOR 5TH TILE
- 10:13 A.M. 5TH PIPE IN. CHECKED ELEVATION = PT #41
- 11:00 A.M. 6TH PIPE IN. CHECKED ELEVATION = PT #45. PICT 4860. FOUND PIECE OF CRUSHED SING HDPE PRIVATE TILE IN BANK OF EXCAVATION.
- 11:40 A.M. 7TH PIPE IN. CHECKED ELEVATION = PT #46
- 12:30 P.M. 8TH PIPE IN. CHECKED ELEVATION = PT #47. TRENCH 4' WIDE. PICT 4864
- 1:14 P.M. 9TH PIPE IN. CHECKED ELEVATION = PT #48
- 2:00 P.M. 10TH PIPE IN. CHECKED ELEVATION = PT #49.
- 2:05 P.M. STOPPED INSTALLING PIPE TO PARTIALLY BACKFILL HOLE ABOVE BEDDING ROCK
- 2:10 P.M. 11TH PIPE IN. CONTRACTOR BACKFILLING TRENCH. OBSERVER SHOT EAST & NORTH S BUILDING FOR REFERENCE. PICT 4865, 4866, 4867, AND 4868
- 3:00 P.M. TORE DOWN GPS & LEFT SITE

I Certify that the work d	escribed in this report	was incorporated into this contract unless	s otherwise noted.	
Observer's Signature:	Dean Penning	Date Prepared:		
Reviewed by:		Engineer		
			Date Reviewed	

/2017
/2017
WTFS
F1
ACTOR/SUB
ATING WITH
R STARTING TO
AR SAND. PICT
ГО GET BETTEF
GLE WALL
IDES OF HOG
IDES OF HOG





PICT#4856





PICT#4858





PICT#4860





PICT# 4863





PICT# 4865





PICT# 4867



CONSTRUCTION ENGINEERING
OBSERVATION REPORT

NSTRUCTION ENGINEERING	
OR CERTIL MICH DEPORT	

PROJECT NUMBER:	

6867/DD#62 COUNTY, ROUTE, ROAD: S. of HWY D35

LOCATION: NW1/4 SE1/4 Sect. 15/Twp. 88/Rge. 20

DATE:

SHEET NO.

DAYS OF WEEK:

DESCRIPTION OF WORK AND MATERIAL USED FOR EACH OPERATION, INCLUDING CONT NAME, ITEM NO. AND LOCATION

- 7:35 A.M. OBSERVER ARRIVED ON SITE. QUALITY DRAINAGE SOLUTIONS ON SITE ALREADY WI CAT TRACK SKIDLOADER, VOLVO EXCAVATOR, AND JD BACKHOE. CREW IS EXCAVA ER NORTH END OF NEWLY INSTALLED 8" HDPE & SOUTH END OF EXISTING 7" VCP TIL INSTALLATION.
- 7:55 A.M. GPS BASE SET UP AT PT #2 & CHECKED INTO PT #3 (GOOD VERTICAL & HORIZONTAL)
- 8:20 A.M. 11TH TILE IN WITH 4" PLUS BEDDING ROCK UNDER TILE AND BEDDING ROCK OVER TO AS PREVIOUS)
- **8:25 A.M.** CHECKED ELEVATION = PT #55
- 8:33 A.M. PICT#1 LOOKING NORTH SHOWING 11TH TILE IN PLACE WITH BEDDING ROCK
- 8:38 A.M. PICT #2 LOOKING SW AT 8"x8"x8" HDPE WYE INSTALLED ON EXISTING 8" HDPE TILE
- 8:56 A.M. PICT #3 LOOKING EAST AT CONNECTION OF NEW 8" HDPE TILE TO EXISTING 7" WEST OF WALL HDPE TILE EAST WITH 8" BAND COUPLER AT JOINT
- 9:13 A.M. 12TH TILE IN. CHECKED ELEVATION = PT #60
- 9:19 A.M. PICT #4869 LOOKING SW AT HDPE BAND AND BAND TO NW WRAPPED WITH FABRIC
- 9:27 A.M. PICT #4870 LOOKING SE AT 8" CLAY/PLASTIC ADAPTER AT WEST CONNECTION
- 10:30 A.M. OBSERVER AND QUALITY DRAINAGE QUIT DUE TO WET RAIN.

I Certify that the work do	escribed in this repo	rt was incorporated into this contract unl	less otherwise noted.	
Observer's Signature:	Dean Penning Date Prepared:			
Reviewed by:		Engineer		
			Date Reviewed	

03/2017			
WTFS			
OF1			
TD A CTTOD /CLID			
RACTOR/SUB			
ITH 4 MAN CREW,			
TING TO UNCOV-			
E TO COMPLETE			
OP OF TILE (SAME			
CLAY AND DUAL			
d			





PICT#Z







PICT#4870





PICT # 4872





PICT# 4874



## CONSTRUCTION ENGINEERING ORSERVATION REPORT

OBSERVATIO	ON REPORT					
PROJECT NUMBER:	6867/DD#62	DAYS OF WEEK:			rifis	
COUNTY, ROUTE, ROAD:	S. of HWY D35	SHEET NO.	1	- <sup>OF</sup> –	1	
LOCATION: NW1/4 SE1/4 Se	ect. 15/Twp. 88/Rge. 20					

DATE:

DESCRIPTION OF WORK AND MATERIAL USED FOR EACH OPERATION, INCLUDING CONTRACTOR/SUE NAME, ITEM NO. AND LOCATION

- 7:25 A.M. CONSTRUCTION OBSERVER ARRIVED ON SITE. SET UP GPS BASE ON PT #2
- 7:45 A.M. CHECKED ON CONTRACTOR WHO IS EXCAVATING ALREADY AT 45° HDPE BEND. CONTRACTOR HAS 3 MAN CREW, VOLVO EXCAVATOR, AND CAT SKIDLOADER
- 8:00 A.M. 1ST TILE PAST 45° BEND IN. CHECKED ELEVATION PT#66. PICT 4970, 4971, AND 4972
- 8:35 A.M. 1ST TILE PAST 45° BEND IN. CHECKED ELEVATION PT#67
- 9:02 A.M. 3RD TILE PAST 45° BEND IN. CHECKED ELEVATION PT#68
- 9:18 A.M. CUT THROUGH 4" HDPE PERF PRIVATE TILE WHILE EXCAVATING. CALLED LEE AND HE SAID TO TRY
  TO RECONNECT IT TO ITSEL.
- 9:35 A.M. 4TH TILE PAST 45° BEND IN. CHECKED ELEVATION PT#69. PICT 4973
- 10:05 A.M. 5TH TILE PAST 45° BEND IN. CHECKED ELEVATION PT#70. PICT 4977
- 10:25 A.M. 6TH TILE PAST 45° BEND IN. CHECKED ELEVATION PT#71
- 10:35 A.M. CUT THROUGH ANOTHER 4" HDPE PERF PRIVATE TILE WHILE EXCAVATING. PICT 4978
- 11:06 A.M. 7TH TILE PAST 45° BEND IN. CHECKED ELEVATION PT#72. ALSO SHOT 8" TO 4" HDPE REDUCER TIED TO 8"x6" TEE FOR PRIVATE TILE TIE IN. PICT 4979 AND 4980
- 11:45 A.M. 8TH TILE PAST 45° BEND IN. CHECKED ELEVATION PT#74
- 12:15 P.M. 9TH TILE PAST 45° BEND IN. CHECKED ELEVATION PT#75
- 12:34 P.M. 10TH TILE PAST 45° BEND IN. CHECKED ELEVATION PT#76. PICT 4981
- 1:11 P.M. 11TH TILE PAST 45° BEND IN. CHECKED ELEVATION PT#77. PICT 4982 AND 4984
- 2:14 P.M. 12TH TILE PAST 45° BEND IN. CHECKED ELEVATION PT#79
- 2:45 P.M. 13TH TILE PAST 45° BEND IN.
- 2:50 P.M. ONE WORKMAN WENT FOR PARTS IN IOWA FALLS. OTHER 2 WORKMAN START BACKFILLING TRENCH
- **3:50 P.M.** CREW WORKING ON TYING 6" HDPE SINGLE WALL PRIVATE TILE TO MAIN TILE. WORKMAN BACK WITH SUPPLIES
- 5:01 P.M. DONE WITH CONCRETE COLLARS AND CREW CONTINUING TO BACKFILL
- 7:30 P.M. OBSERVER LEFT SITE WITH CONTRACTOR STILL BACKFILLING.


I Certify that the work do	escribed in this report w	as incorporated into this contract unless otherwise noted.
Observer's Signature:	Dean Penning	Date Prepared:
Reviewed by:		Engineer
		Date Reviewed

04/06/2017
TWTFS
OF 1
ONTRACTOR/SUB
INTRACTOR/SUB
CONTRACTOR HAS 3
2
2
ND HE SAID TO TRY
4978
PE REDUCER TIED TO
ACKFILLING TRENCH
VORKMAN BACK
. 1
ted.
ewed






PICT# 4971






PICT# 4973






PICT#4975






PICT# 4978





PICT# 4980






PICT#4982







PICT#4985











PICT# 4989






PICT# 4991





PICT # 4993

















PICT # 5001









PICT 5005






PICT# 5007










PICT # 50/1



```
6867 4-06-2017DP
  1,10000.000,10000.000,1000.000,cpt, 2,10000.000,10000.000,1122.405,Autonomous Setup,
   3,9954.168,9344.162,1124.477,surv mark,
   4,9626.948,9924.345,1117.327,gs locate,
   5,9651.983,9922.988,1110.692,cpp8 top,
   6,9648.190,9924.069,1110.729,cpp8 top,
 7,9672.042,9924.086,1117.812,gs locate,
8,9713.241,9921.523,1118.569,gs locate,
9,9753.487,9919.909,1118.850,gs locate,
10,9798.350,9918.717,1119.227,gs locate,
11,9831.169,9912.377,1119.065,gs locate,
  12,9859.709,9882.751,1118.173,gs locate,
  13,9873.698,9843.643,1117.398,gs locate, 14,9882.456,9812.439,1116.703,gs locate,
  15,9886.663,9783.824,1116.773,gs locate,
  16,9893.867,9749.343,1116.484,gs locate,
 17,9899.392,9702.860,1116.451,gs locate,
18,9899.679,9674.934,1116.117,riser15 e side,
19,9905.271,9669.438,1115.893,gs locate,
20,9915.869,9653.111,1111.768,bint fl,
  21,9595.439,9414.971,1114.534,tint fl, 22,9574.001,9898.485,1117.207,riser15 e side,
  23,9582.440,9927.184,1110.520,tee8_top e-w-n,
24,9582.706,9925.966,1110.687,TOP 7" VCP (0.62' TOP TO FL), 25,9582.367,9928.053,1110.570,TOP 7" VCP (0.62' TOP TO FL), 26,9909.783,9652.971,1112.411,TOP 6" VCP (0.57' TOP TO FL), 27,9582.536,9927.010,1110.005,FL NEW, 28,9909.784,9652.971,1111.841,FL NEW, 28,9909.784,9652.971,9909.784,9909.784,9909.784,9909.784,9909.784,9909.784,9909.784,9909.784,9909.784,9909.784,9909.784,9909.784,9909.784,9909.784,9909.784,9909.784,9909.784,9909.784,9909.794,9909.794,9909.794,9909.794,9909.794,9909.794,9909.794,9909.794,9909.794,9909.794,9909.794,9909.794,9909.794,9909.794,9909.794,9909.794,9909.794,9909.794,9909.794,9909.794,9909.794,9909.794,9909.794,9909.794,9909.794,9909.794,9909.794,9909.794,9909.794,9909.794,9909.794,9909.794,9909.794,9909.794,9909.794,9909.794,9909.794,9909.794,9909.794,9909.794,9909.794,9909.794,9909.794,9909
  29,9909.365,9404.343,1119.542,IR 34 YC 19957,
  30,9567.129,9405.420,1118.406,IR 34,
  31,9568.745,9941.371,1116.633,IR 34,
  32,9911.042,9940.349,1121.000, IR 34 YC 19957
  33,23560.910,4046.087,1039.521,HC GPS MON 8055,
35,9584.142,9918.760,1110.734,TOP 7" VCP TILE (0.65' TOP TO FL),
 36,9584.142,9918.760,1110.734,10P 7 VCP TILE (0.03 TOP TO FINE 36,9584.142,9918.760,1110.084,FL NEW, 37,9584.924,9919.164,1110.933,TOP 8" HDPE TILE (0.73' TO FL), 38,9603.711,9913.281,1110.978,TOP 8" HDPE TILE (0.73' TO FL), 40,9623.519,9910.649,1111.036,TOP 8" HDPE TILE (0.73' TO FL), 41,9683.540,9910.187,1111.113,TOP 8" HDPE TILE (0.73' TO FL), 41,9683.529,9908.099,1111.237,TOP 8" HDPE TILE (0.73' TO FL), 42,9663.505.9909.167,1111.187,TOP 8" HDPE TILE (0.73' TO FL),
  42,9663.505,9909.167,1111.187,TOP 8" HDPE TILE (0.73' TO FL),
  43,9667.988,9914.694,1115.010,TOP 4" CPP TILE,
 44,9690.184,9903.183,1116.534,TOP 4" CPP TILE,

45,9703.553,9907.271,1111.298,TOP 8" HDPE TILE (0.73' TOP TO FL,

46,9723.505,9907.091,1111.366,TOP 8" HDPE TILE (0.73' TOP TO FL),

47,9743.526,9906.118,1111.419,TOP 8" HDPE TILE (0.73' TOP TO FL),
 48,9763.473,9904.757,1111.494,TOP 8" HDPE TILE (0.73' TOP TO FL),
  49,9783.722,9903.679,1111.546,TOP 8" HDPE TILE (0.73' TOP TO FL),
  50,9628.403,9881.296,1120.549,BLD SE COR,
  51,9679.566,9881.115,1120.671,BLD NE COR,
52,9760.203,9880.854,1121.486,BLD SE COR,
53,9811.426,9880.567,1121.477,BLD NE COR,
54,9808.970,9504.605,1121.205,BLD NW COR,
55,9803.759,9903.317,1111.623,TOP 8" HDPE TILE (0.73' TO FL),
56,9584.768,9915.666,1110.709,TOP 7" VCP TILE (0.62' TOP TO FL),
57,9583.908,9919.862,1110.821,TOP 8"*8"*8" HDPE WYE TILE TO NW,
  58,9583.413,9921.929,1110.736,TOP EXISTING 8"*8"*8" HDPE WYE TO SW,
  59,9587.015,9918.378,1110.939,TOP 8" HDPE BAND TILE (,
  60,9823.726,9902.681,1111.670,TOP 8" HDPE TILE (0.73' TO FL),
61,9584.506,9917.006,1110.847,TOP 8" HDPE BAND, 62,9585.236,9919.039,1110.935,TOP 8" HDPE TILE (0.73' TO FL), 63,9584.668,9915.661,1110.768,TOP 8" HDPE TILE (0.73' TO FL),
 64,9589.434,9923.191,1111.576,TOP 8" CLAY/PLASTIC COUPLER (0.73' TO FL),
```

Page 1

```
6867 4-06-2017DP
  65,9824.419,9902.517,1111.678,TOP 8" HDPE 45 BEND (0.73'TO FL), 66,9835.875,9885.988,1111.742,TOP 8" HDPE TILE (0.73' TO FL),
  67,9844.675,9867.899,1111.797,TOP 8" HDPE TILE (0.73' TO FL),
68,9853.083,9849.735,1111.848,TOP 8" HDPE TILE (0.73' TO FL),
69,9860.410,9831.099,1111.908,TOP 8" HDPE TILE (0.73' TO FL),
70,9865.692,9811.794,1111.972,TOP 8" HDPE TILE (0.73' TO FL),
71,9870.343,9792.306,1112.039,TOP 8" HDPE TILE (0.73' TO FL),
72,9875.359,9772.882,1112.107,TOP 8" HDPE TILE (0.73' TO FL),
73,9872.833,9782.088,1112.071,TOP 8"TO 4" REDUCERTILE TEE (0.73' TO FL),
74,9880.882,9753.619,1112.183,TOP 8" HDPE TILE TEE (0.73' TO FL),
75,9886.546,9734.361,1112.247,TOP 8" HDPE TILE TEE (0.73' TO FL),
76,9891.742,9714.825,1112.299,TOP 8" HDPE TILE TEE (0.73' TO FL),
77,9896.601,9695.407,1112.356,TOP 8" HDPE TILE TEE (0.73' TO FL),
78,9900.835,9689.662,1111.735,TOP 8" SW PERF TILE END PLUGGED,
79,9903.039,9676.045,1112.399,TOP 8" HDPE TILE (0.73' TOP TO FL),
80,9910.741,9652.993,1112.440,TOP 6" VCP (0.57' TOP TO FL),
81,9901.306,9674.287,1112.094,TOP 4" PVC PIPE (0.35'TOPTOFL),
82,9899.630,9674.027,1112.019,TOP 4" PVC PIPE (0.35'TOPTOFL),
83,9899.248,9673.959,1111.628,FL PVC PIPE (0.35'TOPTOFL),
  68,9853.083,9849.735,1111.848,TOP 8" HDPE TILE (0.73' TO FL),
  83,9899.248,9673.959,1111.628,FL PVC PIPE (0.35'TOPTOFL),
  84,9910.661,9652.942,1112.499,TOP 8" FRATCO REDUCER,
  85,9908.273,9656.539,1112.522,TOP 8" HDPE TILE (0.73' TO FL),
 86,9854.051,9829.838,1114.949,TOP 4" PERF CPP TILE S SIDE,
87,9869.802,9819.884,1114.597,TOP 4" PERF CPP TILE N SIDE,
88,9910.418,9652.844,1112.611,TOP 8" HDPE 45 BEND (0.73'TOPTOFL),
89,9907.216,9655.570,1112.503,TOP 8" HDPE 45 BEND (0.73'TOPTOFL),
90,9582.562,9927.140,1110.683,TOP 8" HDPE TEE (0.73'TOPTOFL),
  91,9583.660,9927.409,1110.644,TOP 8" HDPE BAND,
  92,9582.223,9928.025,1110.595,TOP 8"EXTERNAL/INTERNAL FRATCO COUPLER,
  93,9583.032,9924.291,1110.782,TOP 8" HDPE BAND,
  94,9903.460,9674.420,1112.399,TOP HDPE TILE,
  95,9869.632,9781.934,1114.538,TOP 4" CPP TILE TEE, 96,9872.108,9781.854,1112.379,TOP 4" CPP TILE TEE,
 97,9816.019,9671.970,1122.837,TOP FAN CONC,
98,9903.039,9676.045,1111.660,FL,
99,9889.048,9674.149,1112.528,TOP 4" PVC PIPE (0.35'TOPTOFL),
100,9902.560,9674.253,1111.822,FL TEE S,
101,9890.076,9674.184,1112.567,TOP 4" PVC GATE VALVE (0.40' TOPTOFL),
103,9902.562,9674.199,1112.225,TOP 4" CPP,
104,9805.305.9674.072.1112.491.TOP 4" CPP,
 104,9895.395,9674.072,1112.491,TOP 4" CPP, 105,9890.242,9674.429,1112.390,TOP 4" CPP,
  8054,8597.084,4604.774,1102.260, Remote Elevation Benchmark,
  8055,8597.083,4604.763,1102.260,8054,
```



### **Drainage Work Order Request For Repair**Hardin County

Date:	10/29/2018					
Work Order #:	WO00000231					
Drainage District:	Drainage Districts \D	D 38 (51063				
Sec-Twp-Rge:	15-89-22	_ Qtr Sec:	NE			
Location/GIS:	89-22-15-200-004					
Requested By:	Justin Huebner					
Contact Phone:	(641) 780-1423					
Contact Email:						
Landowner (if different):						
Repair labor, material	except 15 acres unde & could have a contr	er water. Wo	ould love to have i ere in 2 days. Plea	n SE NE 15-89-22. All crops are out t fixed right away to finish harvesting ase call when going to be out.		
Repaired By:				Date:		
Please reference work order # and send statement for services to:			services to:	Hardin County Auditor's Office Attn: Drainage Clerk 1215 Edgington Ave, Suite 1 Eldora, IA 50627 Phone (641) 939-8111 Fax (641) 939-8245		
For Office Use Only						
Approved:				Date:		



## Hardin County Auditor's Office

 $W \xrightarrow{N} E$ 

0 0.0325 0.065 0.13 0.195 0.26

Date: 10/29/2018





### **Drainage Work Order Request For Repair**Hardin County

Date:	10/29/2018					
Work Order #:	WO00000232					
Drainage District:	Drainage Districts \DD 165 Main (51180)					
Sec-Twp-Rge:	05-89-19	Qtr Sec:	SW			
Location/GIS:	89-19-05-300-001					
Requested By:	Bill Ibeling					
Contact Phone:	<u>(</u> 641) 373-1732					
Contact Email:						
Landowner (if different):						
Description:	DD 65 Main - Depression at least 3 feet deep between fence and creek just east of S Ave, south of hog buildings in 5-89-19. Crops are out.					
			·			
Repair labor, materials	s and aquinment:					
Repair labor, materials	s and equipment:					
Repaired By:				Date:		
Please reference work	order # and send stat	tement for	services to:	Hardin County Auditor's Office		
				Attn: Drainage Clerk		
				1215 Edgington Ave, Suite 1		
				Eldora, IA 50627		
				Phone (641) 939-8111		
				Fax (641) 939-8245		
For Office Use Only						
Approved:				Date:		

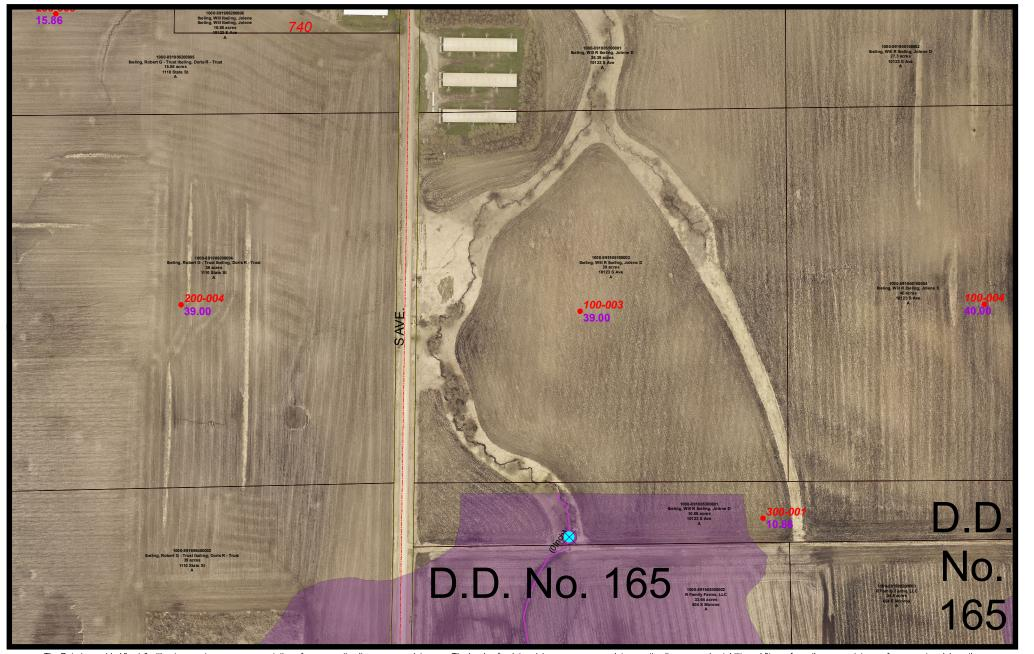


### Hardin County Auditor's Office

 $W \longrightarrow E$ 

Date: 10/29/2018

0 0.025 0.05 0.1 0.15 0.2 Miles





### **Hardin County Drainage**

Drainage Districts \DD 167 (51191) WO00000208

**Begin Date:** 4/26/2018

Status: Engineer Report - Engineer Creating Report

**Description:** DD 167 - Blowout in lower end of waterway in NE SE 4-86-20 with "babies" northwest of it. The ground cover over

the tile in this area is very shallow.

**Work Order Detail Summary** 

Requested By: Robert Jenson

Email:

Phone: (641) 849-0341
Landowner: Neil Martin
GIS #: 86-20-04-400-002

**Sec-Twp-Rge:** 04-86-20 NE SE

Expenses:					Contract/Estimate:		
Date	ExpenseCode	Vendor	Description		Amount	Description	Amount
9/24/2018	Engineering	Clapsaddle-Garber Assoc	DD 167 ENG SVCS 7/13-9/14		\$274.90		
9/28/2018	Engineering	Clapsaddle-Garber Assoc	ENG SVCS 7/13-9/14		\$274.90		
10/22/2018 Engineering		Clapsaddle-Garber Assoc	DD 167 ENG SVCS 9/14-10/12		\$964.00		
				Total:	\$1,513.80		

#### Notes:

#### Note

5-2-2018 BOS approve work order request and for CGA to investigate. If a simple fix, CGA should continue with hiring a contractor through the lottery system.

7/11-Evidence of blockage. BOS set landowner mtg for 7/25/18 at 11:00 am. Tina to research the history of the DD.

7/25-CGA to create engineer's report with both repair and improvement options. Repair to include a single line repair and replacing both lines into one. Reclassification may be considered when eng rpt is discussed.

10/29/18-Robert Jensen was in and would like the blowout repaired. Crops are out and will have cattle out there in 3 weeks. Blowout is still flagged.



### **Drainage Work Order Request For Repair** Hardin County

Date:	8/9/2018					
Work Order #:	WO00000224					
Drainage District:	Drainage Districts \DD	(5124				
Sec-Twp-Rge:	01-86-20	Qtr Sec:	NE1/4			
Location/GIS:	86-22-01-200-001	****		····		
Requested By:	Randy Dubberke		- 1-11			
Contact Phone:	(641) 864-3388					
Contact Email:	randeb@netins.net			<del></del>		
Landowner (if different):	RanShell, LLC					
Repair labor, materials	district boundaries bu ditch lying east of H A	t draining i		n 2 & NW1/4 Section 1 (outside ing land in NE1/4 Section 1 to get to		
Repaired By:				Date:		
Please reference work order # and send statement for services to:			services to:	Hardin County Auditor's Office Attn: Drainage Clerk 1215 Edgington Ave, Suite 1 Eldora, IA 50627 Phone (641) 939-8111 Fax (641) 939-8245		
For Office Use Only						
Approved:				Date:		

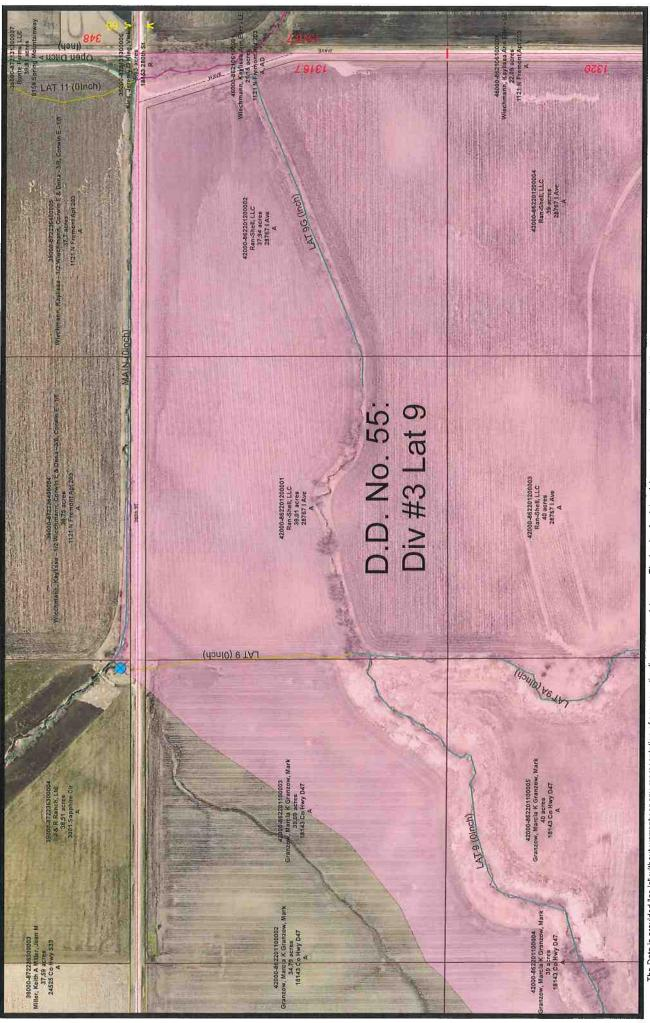
# Hardin County Auc




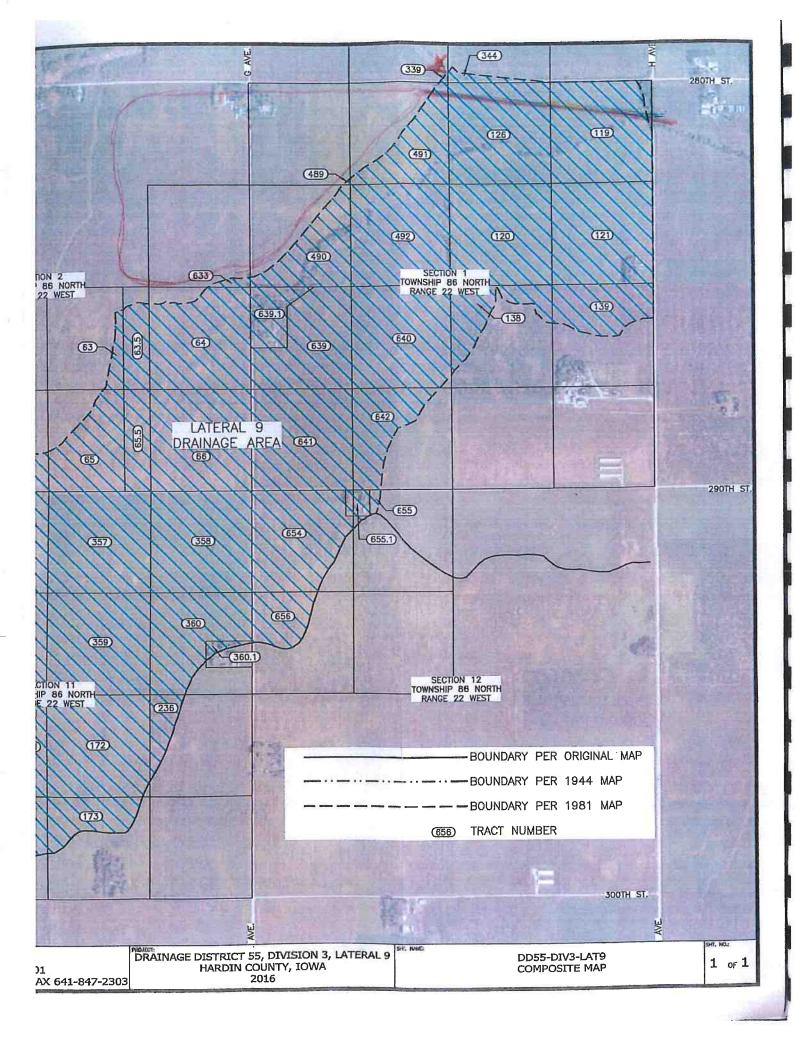
Date: 8/9/2018

		0
COLLEY	Office	0.21
	ditor's	0.14









#### **Drainage District:**

#55 Div 3, Lat 9

#### **Investigation Summary:**

- Landowner in the NE¼ Section 1, Township 86 North, Range 20 West reported overland flow of water originating from the NE¼ Section 2 T87N R20W and NW¼ Section 1 T87N R20W due to plugged tile outlet.
- Visual observation found a blowout/sinkhole on the south side of 280<sup>th</sup> Street with water coming out and flowing overland in a northerly direction beneath 280<sup>th</sup> Street via a 24-inch CMP culvert and continuing to the Main Open Ditch of D.D. No. 55 Div 3.
- The 12-inch CMP outlet into said Main Open Ditch was found to have no flow coming from it. The area around this outlet was found to contain woody brush, cottonwood trees, and a fiberoptic utility crossing it.

### Contractor Time and Materials (spent while CGA was on-site):

None recorded, only investigation performed.

### Additional Actions Recommended:

- Excavate the blowout/sinkhole to determine the cause of the blockage. If it cannot be determined from said excavation, CCTV inspection may need to be performed to find cause of blockage.
- Remove woody brush and cottonwood trees whose roots may plug the Lateral 9 tile.
- Rodent-guard should be installed on 12-inch CMP outlet.



CONSTRUCTION ENGINEERING OBSERVATION REPORT	DATE:	8/30/18
PROJECT NUMBER:  COUNTY, ROUTE, ROAD:  LOCATION:  DO55, DIV3, LAT 9  LOCATION:  DESCRIPTION OF WORK AND MATERIAL USED FOR NAME, ITEM NO. AND LOCATION  County, 75,		
OROUGE TO INTERSECTION OF LATY, 0055, NO WATER COMING OUT OF WAT 9 CMP OUTCET. ALSO REMOVE ALL TREES		
COMON WOOD	E Spread	TRIFES WARES COMING O
280M St		
e deep some cut	BIOW-OUT WITH WAT	PR RUNUNG TO SURFACE COMP
Certify that the work described in this report was incorpora	ted into this contract unless of	herwise noted.
Certify that the work described in this report was incorporal Diserver's Signature:  Reviewed by:	ted into this confract unless of  Date Prepared:  Engineer	herwise noted.

Users\Ryken Standard Forms and Procedures\Company Forms\Construction Engineering Observation Report (1)



LAT 9 ROUTE LOOKNE N. @ OUTLET



LAT 9 ROUTE LOOKING SOUTH

S. BW 280TH ST. NEAR LAT 9. VICINITY Consistons @


SOUTH SIDE SURFACE COMP UNDER 280TH ST. TAKENG BLOWOUT WATER

BLOW-OUT SOUTH OF S. BLW 280TH ST. LAT. 9 VICINITY




missouri XING UPSTREAM From OUTLET






DITCH, LT. 15 SURGAC



WILLOWS STILL OVER TILE

DOI HARDIN CO. OUTLET REJUVINATED



# MINUTES REGULAR DRAINAGE MEETING OCTOBER 18, 2017

Hardin County Board of Supervisors Chairman, Lance Granzow, opened the meeting. Also present were Hardin County Supervisors, Renee McClellan and BJ Hoffman; Lee Gallentine and James Sweeney with Clapsaddle Garber Associates (CGA); Drainage Clerk, Tina Schlemme.

McClellan moved, Hoffman seconded to approve the agenda as presented. All ayes. Motion carried.

Hoffman moved, McClellan seconded to approve the minutes of the October 11, 2017 regular drainage meeting. All ayes. Motion carried.

McClellan moved, Hoffman seconded to approve the claims for payment with pay date of Friday, October 20, 2017. All ayes. Motion carried.

```
DD 98 Hands On Excavating LLC. 4,282.79
DD 55-3 Lat 9 Hands On Excavating LLC. 72,139.49
```

McClellan moved, Hoffman seconded to approve the Contract for Engineering Services between Clapsaddle-Garber Associates and Hardin County Supervisors (Acting as Drainage District Trustees). All ayes. Motion carried.

DD 1 – Hoffman moved, McClellan seconded to approve Change Order #1 with Gehrke, Inc. The change order reduces the project by \$200, from \$149,749 to \$149,549. Approximately 20 feet of 30" tile was installed as galvanized versus the contracted aluminized, which resulted in \$10 less per foot. All ayes. Motion carried.

DD 1 – Granzow stated that a landowner voiced concerns regarding the spoil bank not being large enough where water comes in. Gallentine stated it's possible the bank may erode over time but they have used all the dirt on site. They can truck dirt in for the bank, but it will increase to the project total. The Trustees agreed to wait and see how the area performs over time. Gallentine also updated the Trustees with a few different topics regarding the current project.

- Gehrke, Inc. submitted a letter regarding the headwall that was installed without supervision. The Trustees didn't have any objections to the letter.
- Landowner, Ken Reece, told Gehrke's they wanted the old tile buried on site versus trucking off. A letter signed by Reece was submitted stating his approval. Gallentine stated there will not be a price reduction from Gehrke's.
- Landowner, Arnie Luiken, has 2-3 tiles that currently outlet into the open waterway. The contractor is questioning whether the tiles should be hooked into the district tile or left to outlet to the waterway. It was discussed that the waterway will be passable, so hooking them up to the tile would be ideal. The Trustees agreed though to consult with Luiken and do what option he would like.
- While working on a spot repair on Luiken's land, a concern was discovered. There was an intake off to the side, but it was discovered that there is a pipe on the east side of the main on intake that goes west over the main tile and dumps into a private tile. The private tile then comes back to empty into the main. The contractor feels that an intake should be installed and the two lines removed, which would still leave the private line to the main, but would increase the project by about \$1,000. It was discussed that maybe these tiles were installed at one time to prevent backup. The Trustees agreed to do what Luiken would like.
- There are two spot repairs needed in the D35 road ditch on each side of the road. It appears that the existing roadway culvert is sitting on top of the tile and a repair would undermine the culvert/road. The Trustees agreed to do nothing at this time and repair the two locations as a separate project with options submitted at that time. A reduction change order will result in the current project.

DD 86 – Gallentine updated the Trustees that there are three large trees near Monarch Pond that are within 50 feet of the tile. Two trees closest to the tile were removed at a cost of \$4,000. The third cottonwood tree is about 40 feet from the tile and has a deck built around it. It hasn't been removed yet but will cost \$3,500 to remove it. Hoffman moved, McClellan seconded to remove the third tree but to make the landowner aware of the decision. All ayes. Motion carried.

### Other Business:

DD 72 – Gallentine updated the Trustees that MD Construction has ran into sand on the current project. They have requested a change order to increase the price due to extra work needed. Gallentine needs to review the specs for this project, but typically the project states it is the contractor's responsibility to look at soil types and to bid accordingly. If a change order would occur, it would change the price from \$54/foot to \$79/foot. Currently, MD Construction has ran into about 800' of sand so far. It was agreed that Gallentine will check the specs and report back. The contractor has also suggested placing a fabric on top of the installed tile to prevent sand from entering. The Trustees agreed this was a good idea and a change order will follow. The contractor also requested an extension of the contract deadline, which is spring of 2018. Gallentine felt this request was premature and there should be time to complete the project by the deadline.

McClellan moved, Hoffman seconded to adjourn the meeting. All ayes. Motion carried.



Applicant:	Jay Duncan			_		
Contact Email:	jduncan@heartofic	owa.coop		_		
Contact Phone:	(641) 486-2211			_		
Utility Type:	Communications			_		
Drainage District:	Drainage Districts \	,DD 124 (51139)		_		
Description of Work:		Pair copper cable and swing into 2 new peds for new house. Swing bored with power company into ped and install 6 pair copper cable				
construct, operate a subject to the attack	nd maintain utilitie ned Requirements fo th said requiremen	s on, over, across or or Construction On	or beaneath estab , Over, Across or	r the right, privilege and au plished Hardin County Drain Beneath Established Drain the permit by the Hardin Co	age Districts, age Districts.	
Submit Form and Lo	cation Plan To:	Hardin County Au Attn: Drainage Cla 1215 Edgington A Eldora, IA 50627 Phone (641) 939-824 drainage@hardin	erk .ve, Suite 1 8111 45			
For Office Use Only						
Application Approv						
By:	al:					
			Date:			
	Chairman, Acting as Drainage	e District Trustee	Date:			





# Hardin County Drainage

Drainage Districts \DD 55-3 (51085)\DD 55-3 Lat 9(51244) WO00000134

**Begin Date:** 3/15/2016

tus: Open - Open

DD 55-3 Lat 9 - Scott wants to create a pond in the open waterway that runs through his property (Parcel A). He would do this by building a dam to the open waterway. Scott can meet out there to discuss if needed. Description:

Requested by: Scott Thompson

Email: sthompson@countrylandscapes.com
Phone: (319) 269-0076

Landowner:

**GIS #:** 86-22-01-300-006

Sec-Twp-Rge: 01-86-22 SW

Amount

Contract/Estimate:	Description			
	Amount	\$43.75	\$521.00	\$564.75
				Total:
Expenses:	Description	LEGAL ADVICE	WTD 10/1/17	
E	Vendor	Craig, Smith & Cutler, LLP	Clapsaddle-Garber Assoc	
	Date ExpenseCode	Legal	Engineering	
	Date	5/6/2016 Legal	11/17/2017 Engineering	

## Notes:

## 940

3/16/16-Tina to check with Mike Smith is BOS able to approve or disapprove since improvement.

3/23/16-Lee and Mike both advise against. BOS declined request. Called Scott to inform. Will call Lee if he has questions.

1/23/17-Scott is concerned with the amount of erosion happening to the open creek in his property. He would like an impact study done as the new project will likely cause more erosion and issues. Scott will attend 1/25 mtg to discuss.

1/25/17-Scott to contact Mike Smith re: legality of converting drg ditch into pond and then to compile a rough draft of plans to present at landowner mtg scheduled for 2/22/17 at 12:15 pm.

2/22/17-BOS approve Scott to develop a site plan and design for further review by engineers (Ryken & County) and ot consult with the drg attny to draft a legal agreement with all expenses being paid by Thompson.

4/21/17-Scott says project is still a go. Should get permit from Army Corps around Sept time frame.

10/10/18-It was stated that activity was occuring at Thompsons location-dirtwork and tree removal.

10/26/18-Scott says he has fixed some erosion from Bunte's farm caused by the most recent project (took some soil back to Bunte's). He made a sediment basin and took out a couple trees, which was approved by secondary roads. (Karns is his neighbor.) No further work has been done on the pond as he's been busy with work.